

Evolution and Benefits of Web Based Viewers for Pavement Data

D.J. Swan (Presenter)
Michael Slack
Fugro Roadware





Presentation Overview

- The problem of pavement data
- Evolution of web based viewers
- Types of data available
- Sharing data with everyone
- What is next for this data?



Problems With Pavement Data

- Typical deliveries include:
 - Database tables
 - Image/Data Storage
 - ~1 GB / mile for images
 - ~1 GB / mile for Lidar




Reports / maps



Availability of Historic Data

- Few agencies were able to store multiple years of images
 - Too much data for IT departments
 - Costly to store and backup
 - Not always available to remote locations
- Often only available within the PMS group



Web Viewers

- Web viewers have changed the way people access all kinds of data
 - Single data location
 - Widely viewable
 - Secure and traceable



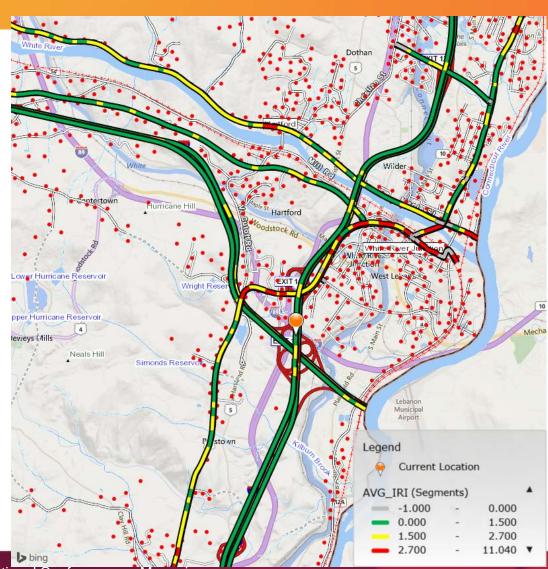
Information Available

Right of Way Images
 1-91 1091 SB 69.905 HARTFORD 1091-00005




Information Available

- Condition Maps
- Custom scales
- Additional assets
- Satellite/Aerial images

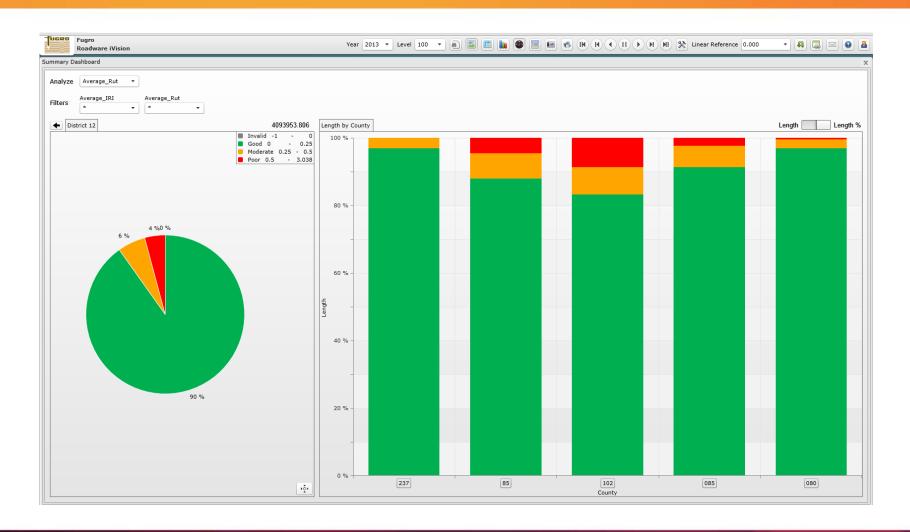


Information Available

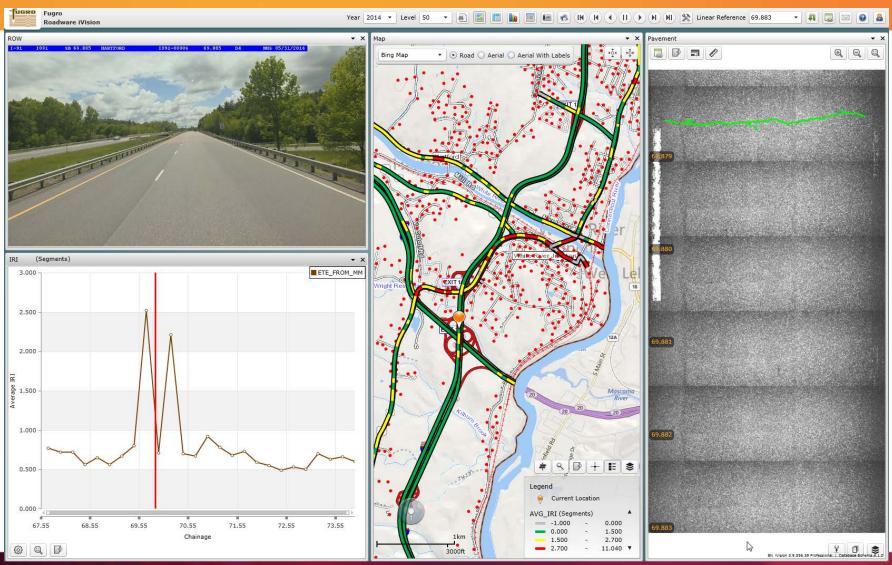
Detailed distress maps



Summary dashboards



All in One Interface




Hosting Alternatives

- Website can be housed within secure intranet
- Agency monitors the server and maintains the database
- Externally hosted



Potential for Future Development

- Making data available in realtime
- Incorporation of more data streams
- Mobile viewing in the field
- More interactive to report field conditions / maintenance



Conclusions

- The more people that can view the data, the more value you will get out of it
- The faster you can get the data, the better
- Web based viewers are becoming widely available and work well with existing IT infrastructure

QUESTIONS

D.J. Swan – <u>djswan@fugro.com</u> Michael Slack – <u>mslack@fugro.com</u>